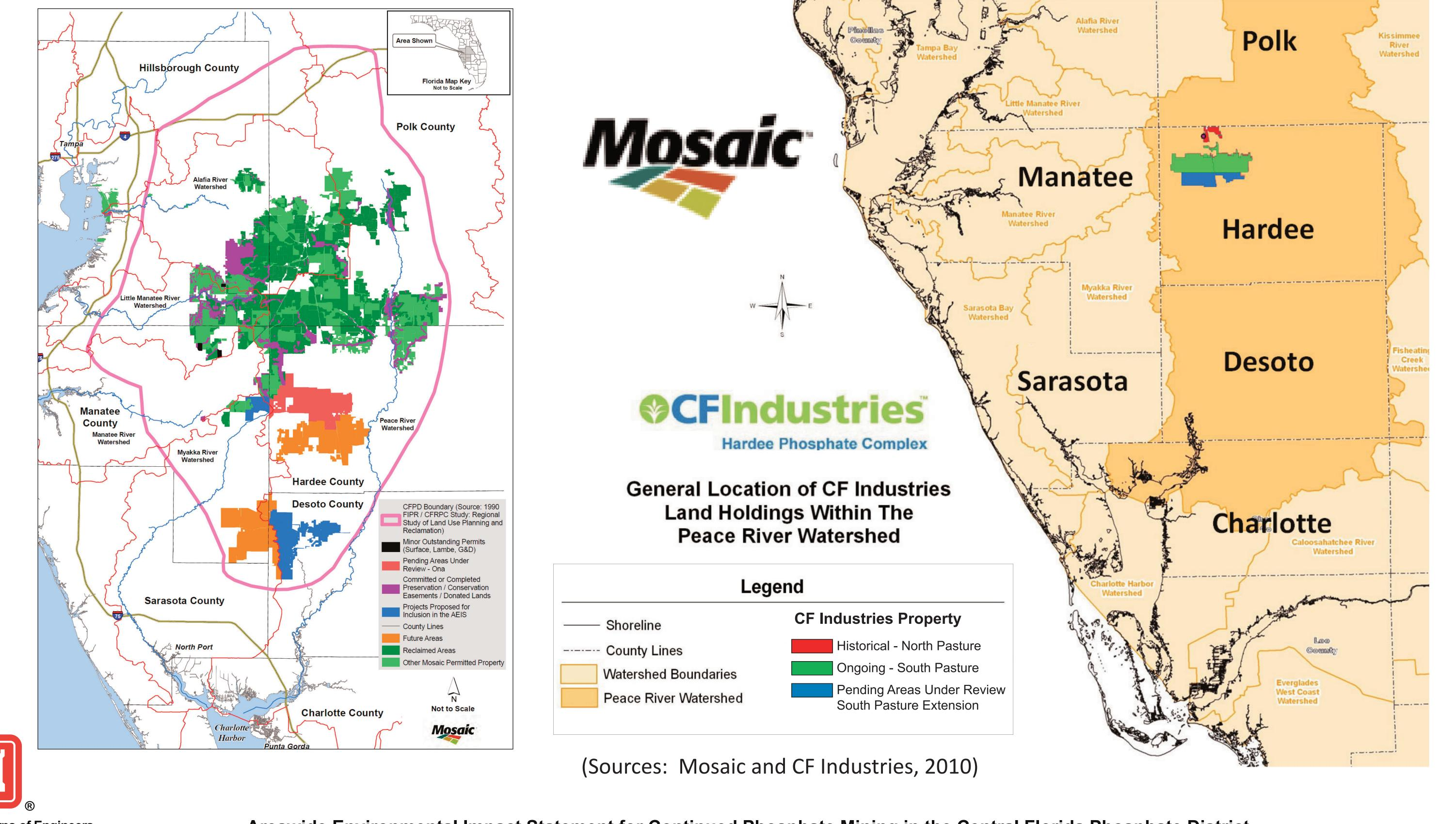
Water Resources Mosaic and CF Industries: Historical, Currently Authorized, and Proposed Phosphate Mine Areas (Forseeable Future)

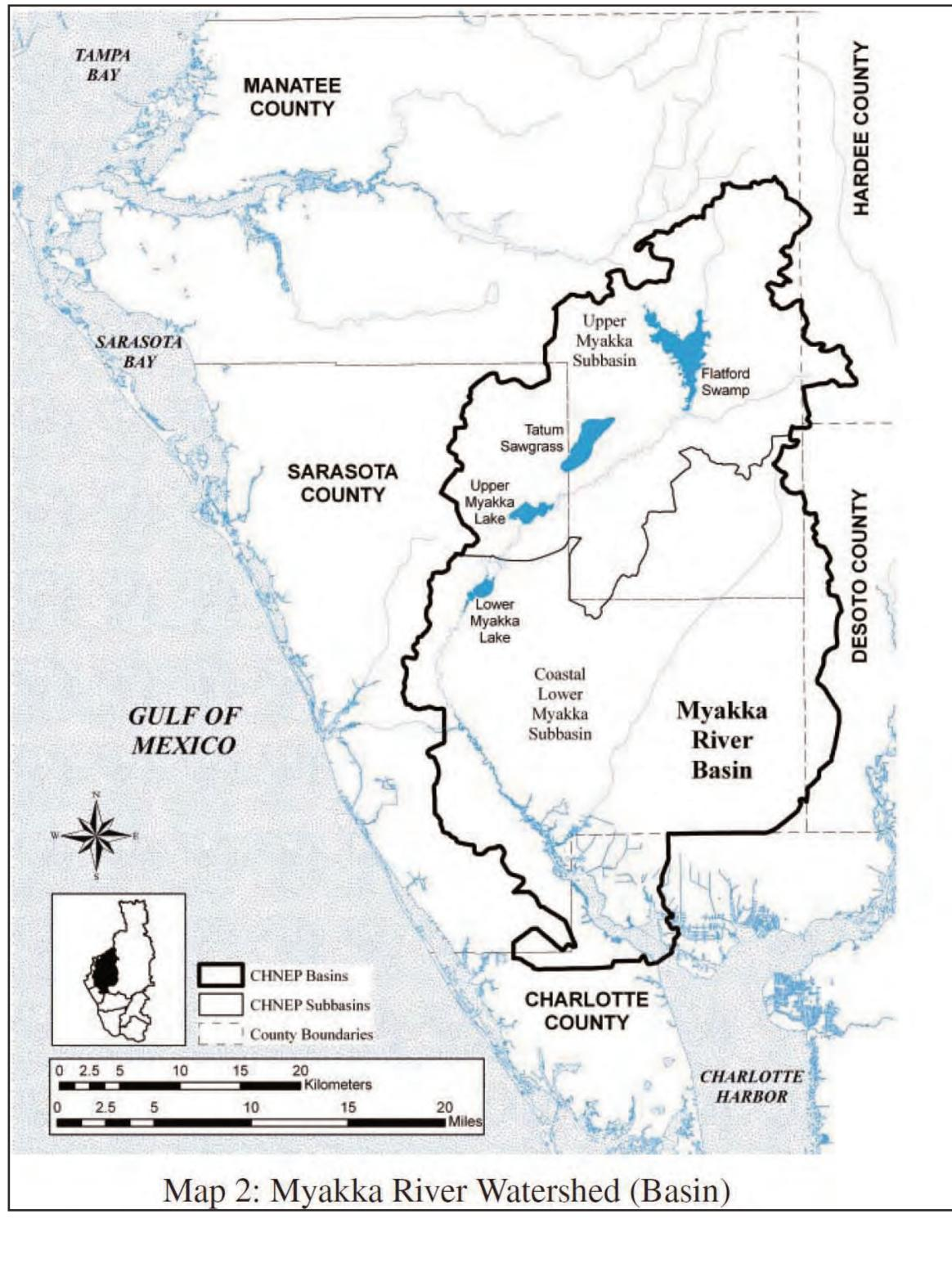


US Army Corps of Engineers **BUILDING STRONG** ®


ES021711072805TPA

Areawide Environmental Impact Statement for Continued Phosphate Mining in the Central Florida Phosphate District

Phosphale District



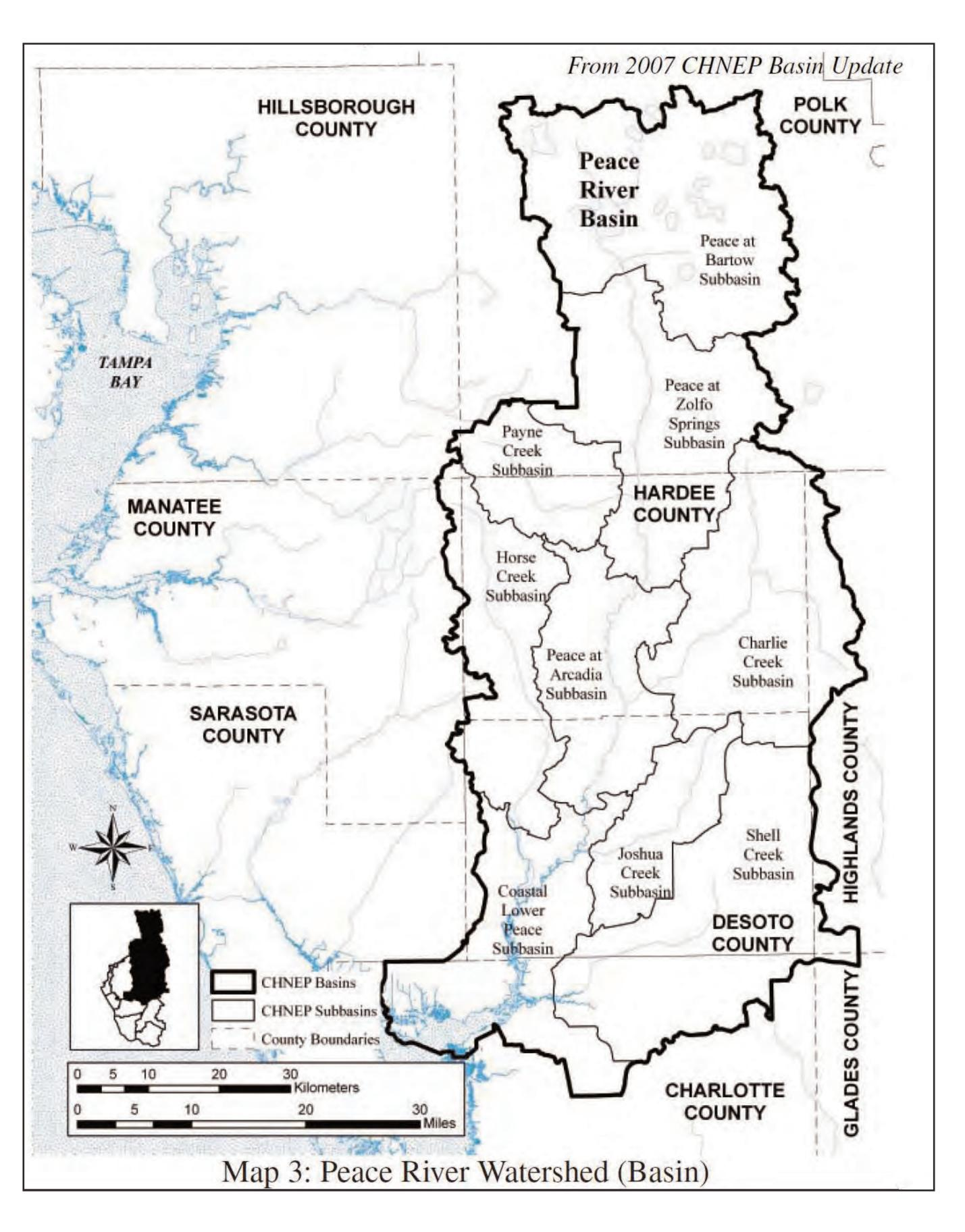
(Source: CHNEP, 2008)



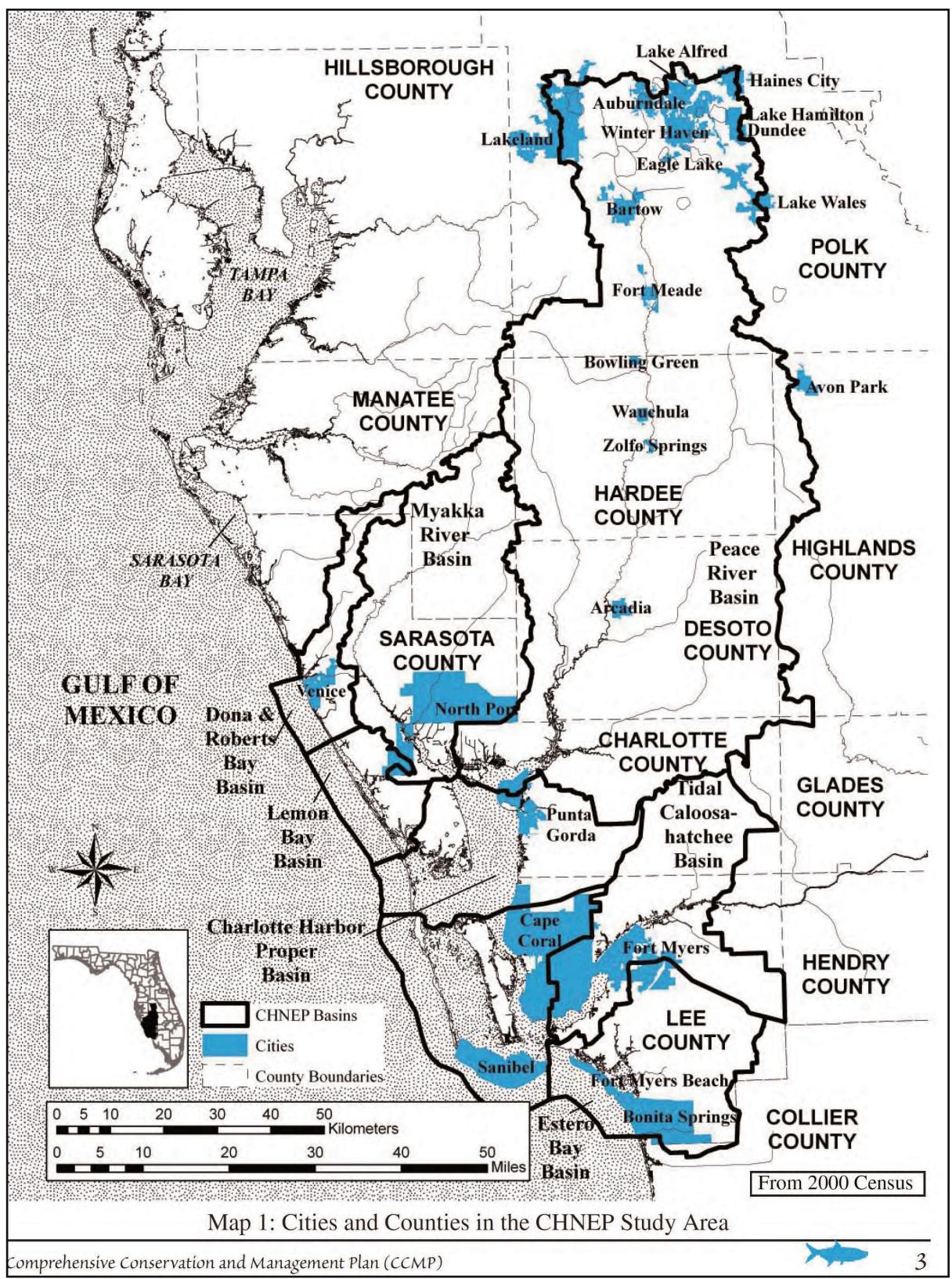
US Army Corps of Engineers **BUILDING STRONG** ®

Areawide Environmental Impact Statement for Continued Phosphate Mining in the Central Florida Phosphate District


Water Resources **AEIS Study Area Key Watersheds**



Water Resources AEIS Study Area Key Watersheds, and Relevant City and County Boundaries

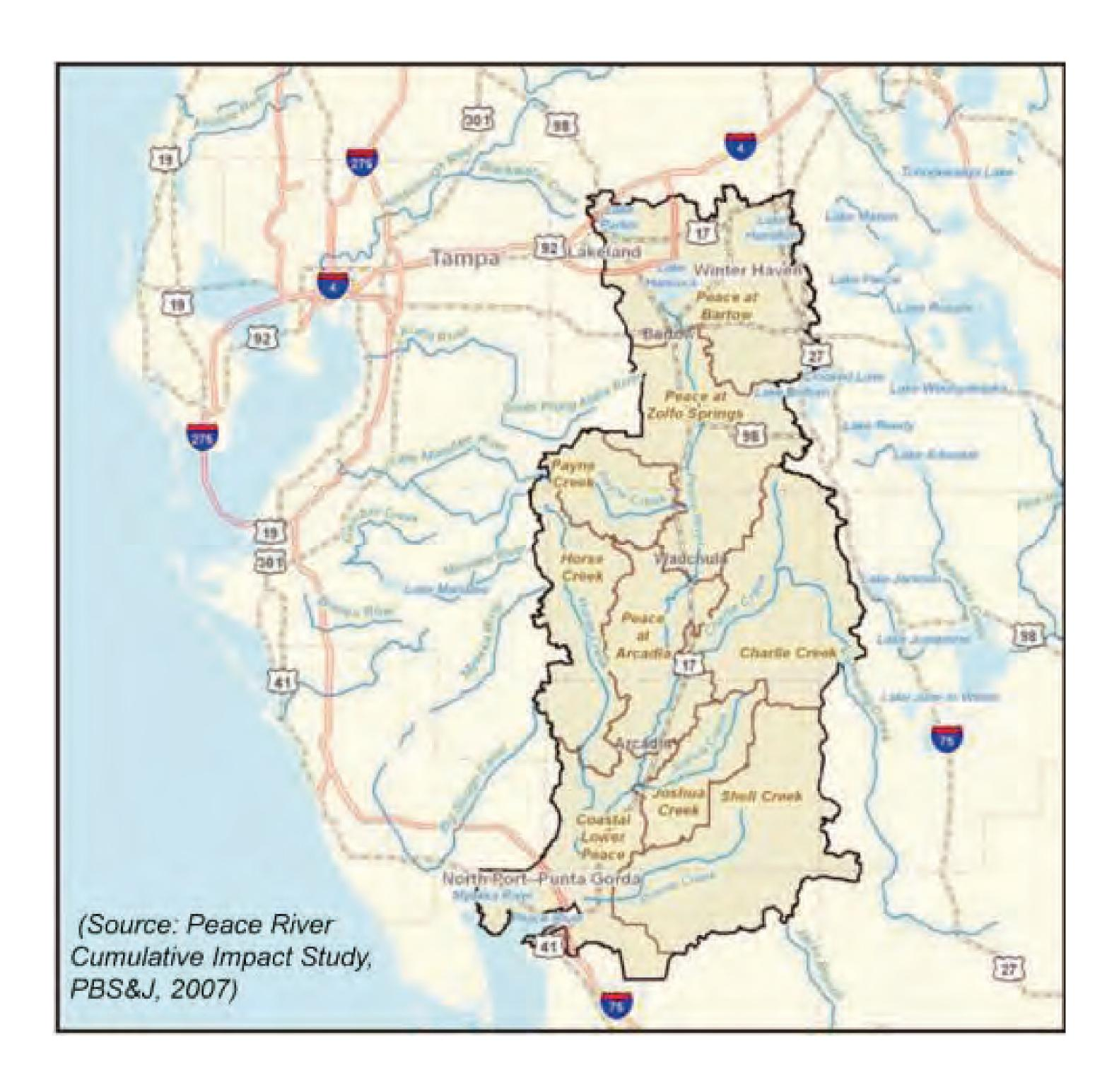




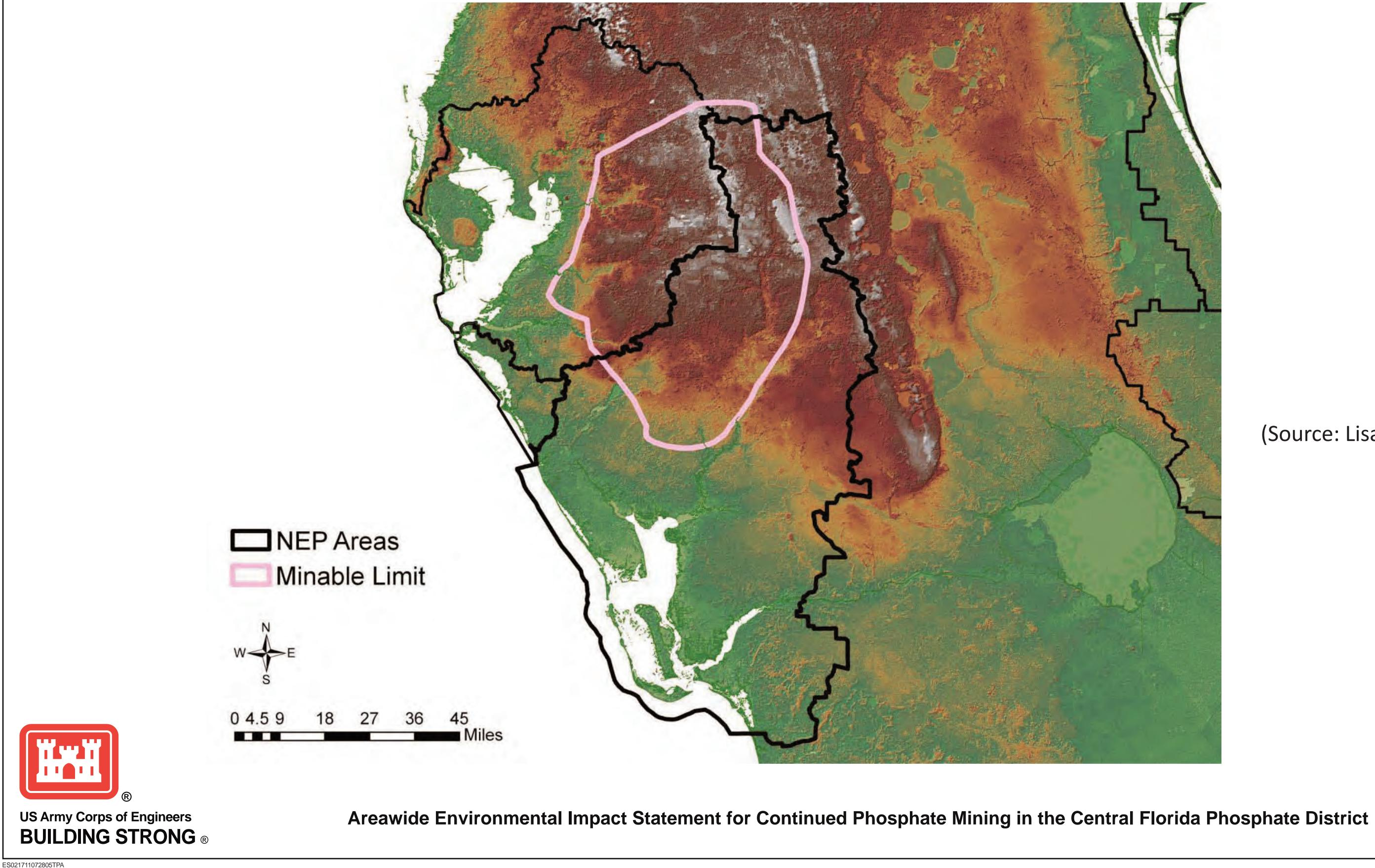


US Army Corps of Engineers **BUILDING STRONG** ®

Areawide Environmental Impact Statement for Continued Phosphate Mining in the Central Florida Phosphate District

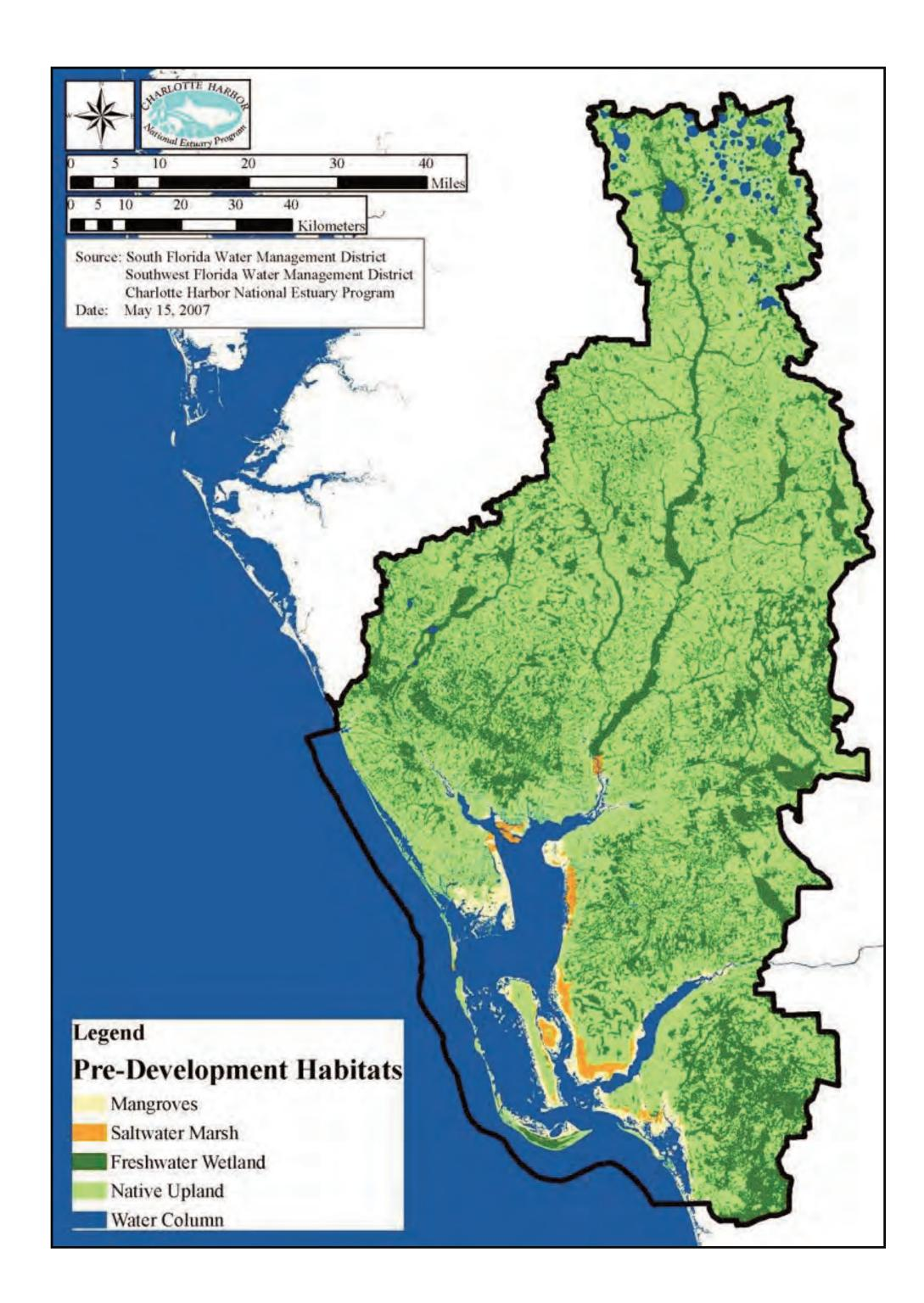



Water Resources Lands Within the Central Florida Phosphate District in Relation to Lands Tributary to SW Florida National Estuaries



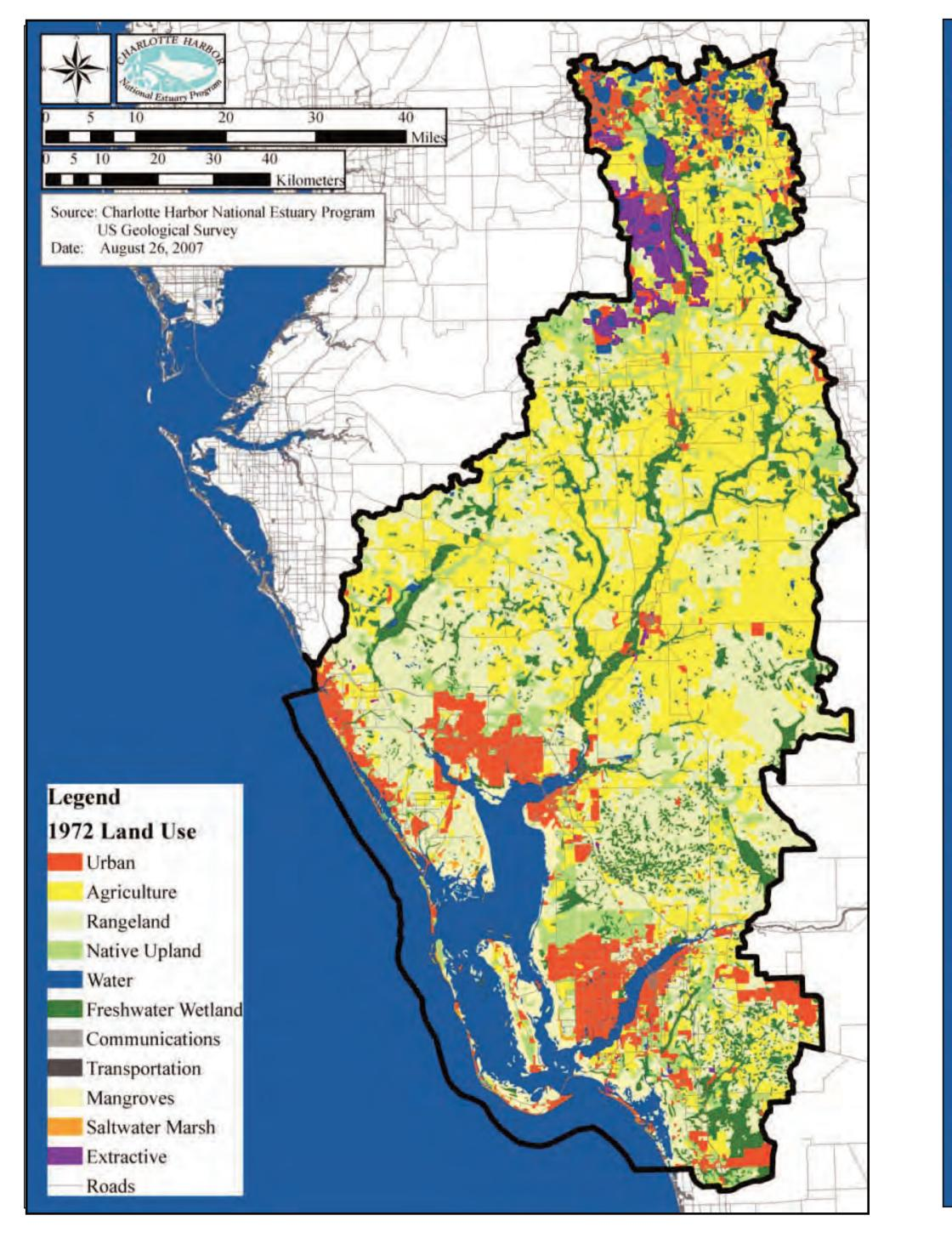
(Source: Lisa Beever/CHNEP, 2010)

Water Resources Land Areas Tributary to the Charlotte Harbor National Estuary: **Changes in Land Use Over Time**



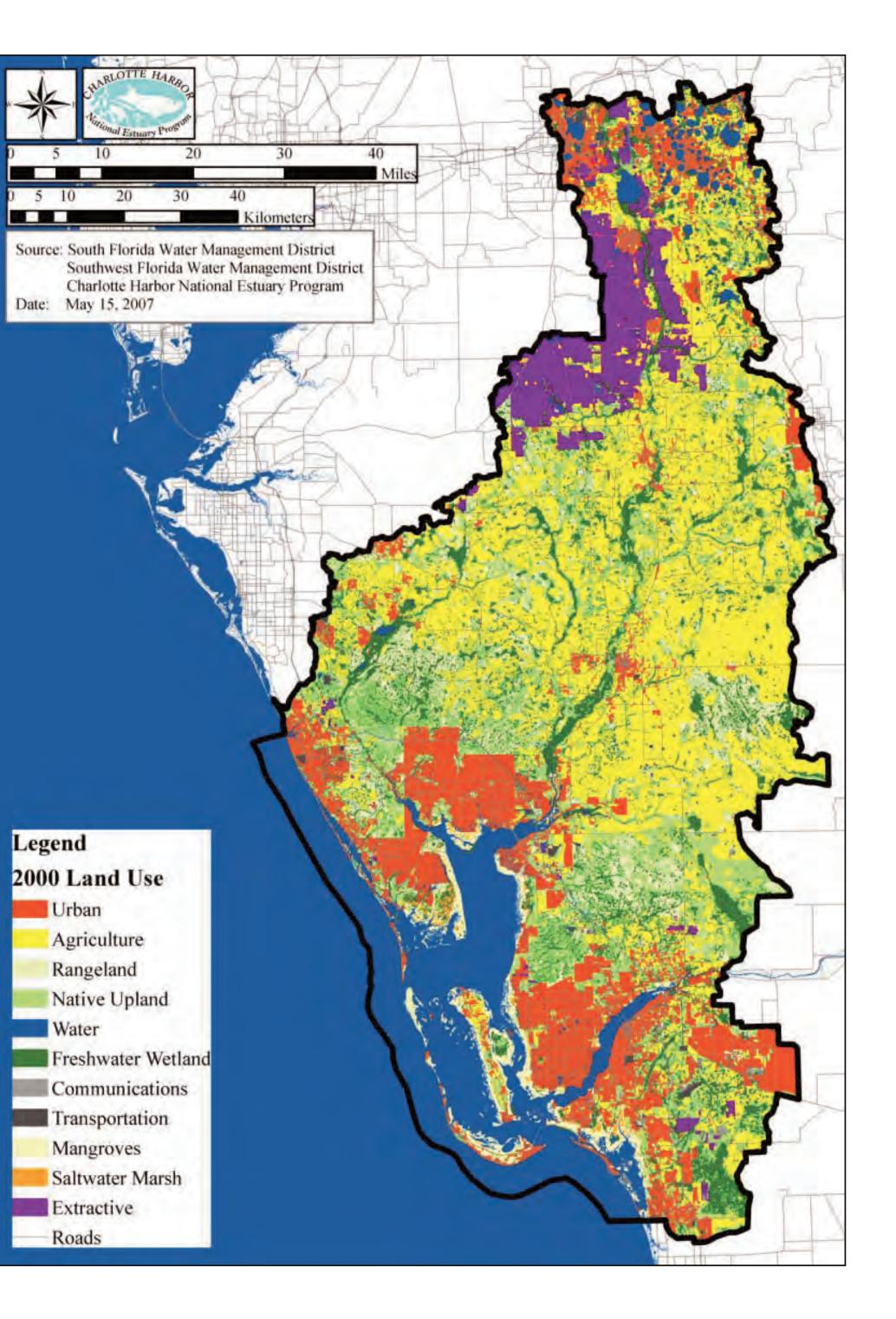


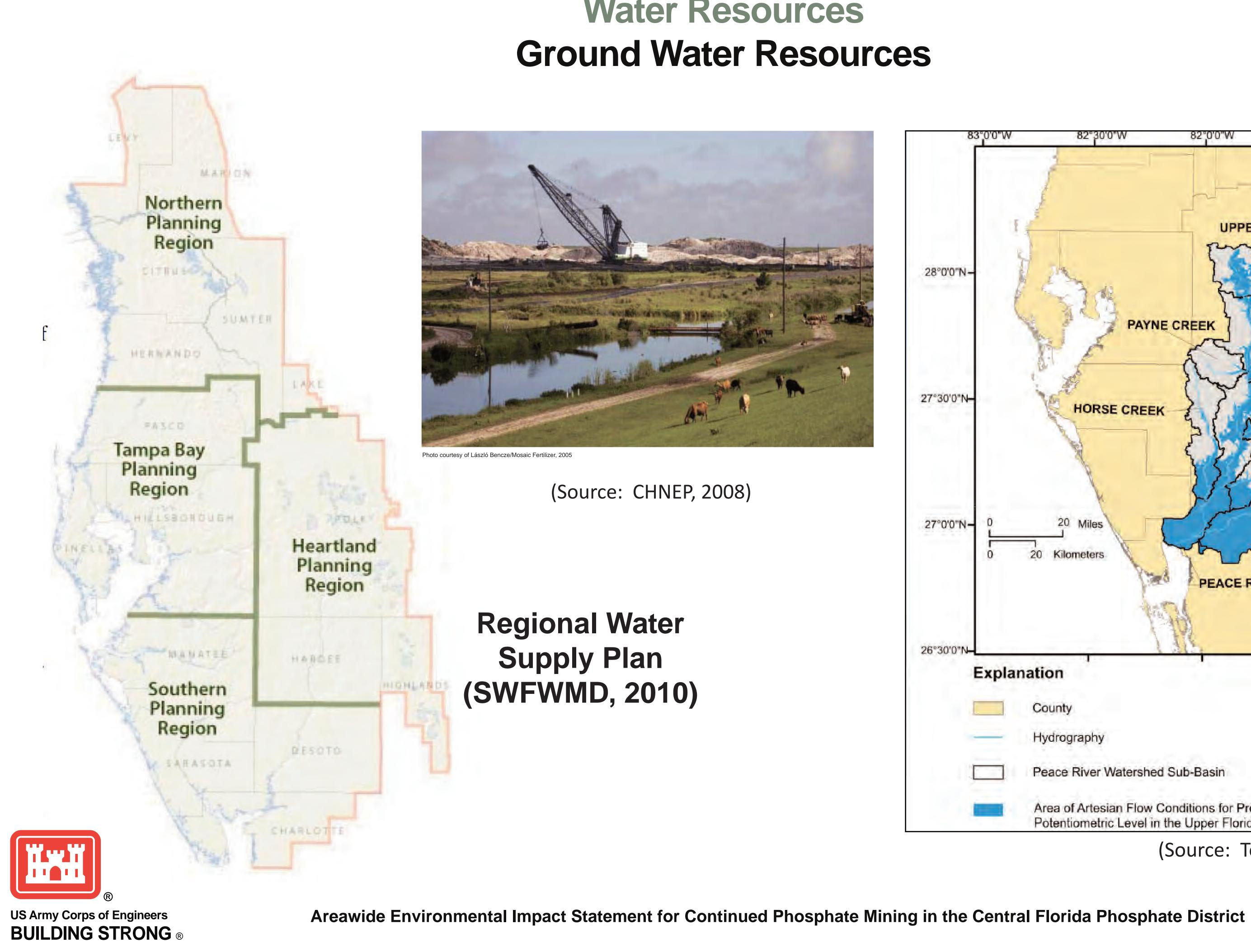
US Army Corps of Engineers BUILDING STRONG ®



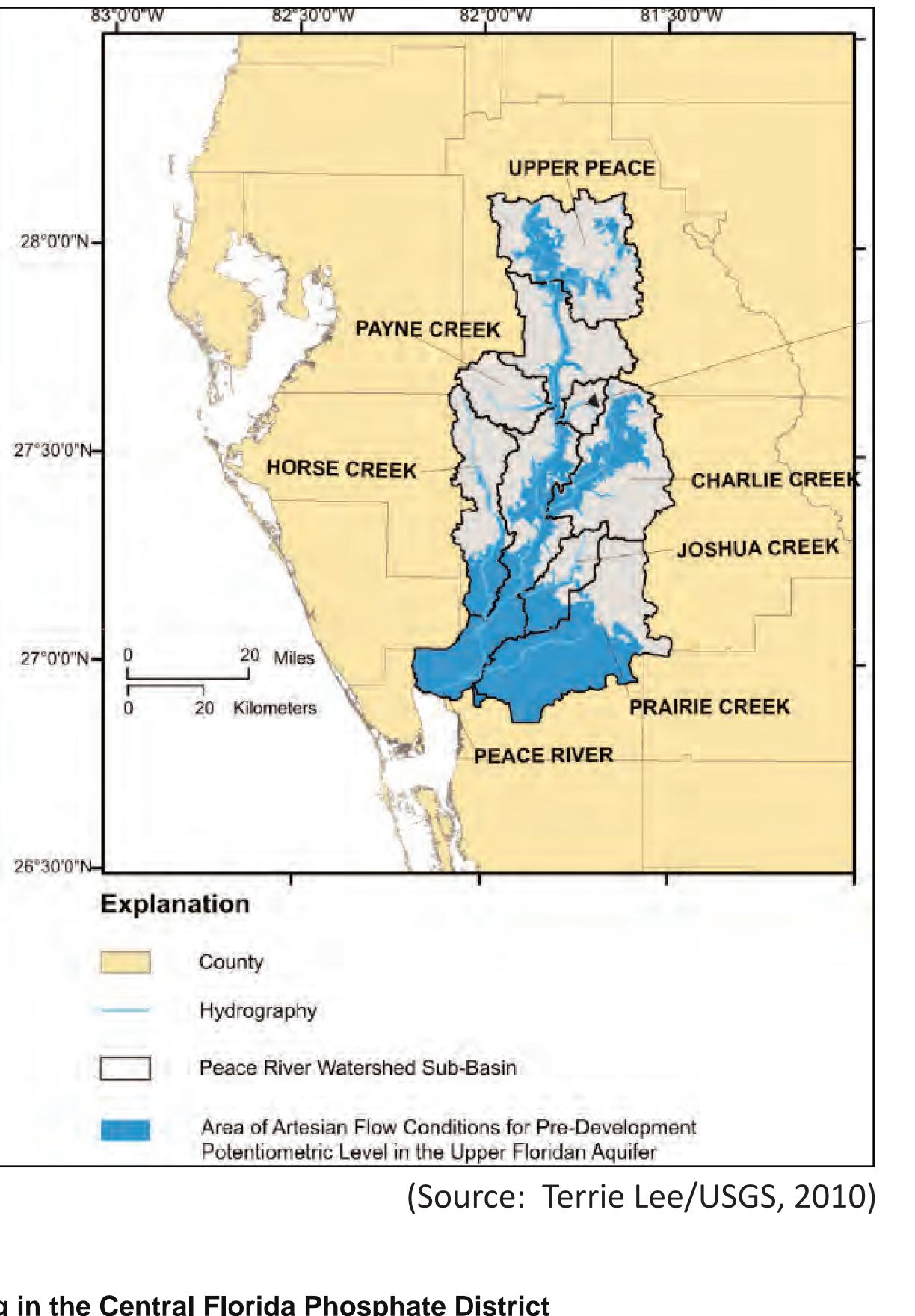
(Source: Lisa Beever/CHNEP, 2010)

Areawide Environmental Impact Statement for Continued Phosphate Mining in the Central Florida Phosphate District






Water Resources **Ground Water Resources**







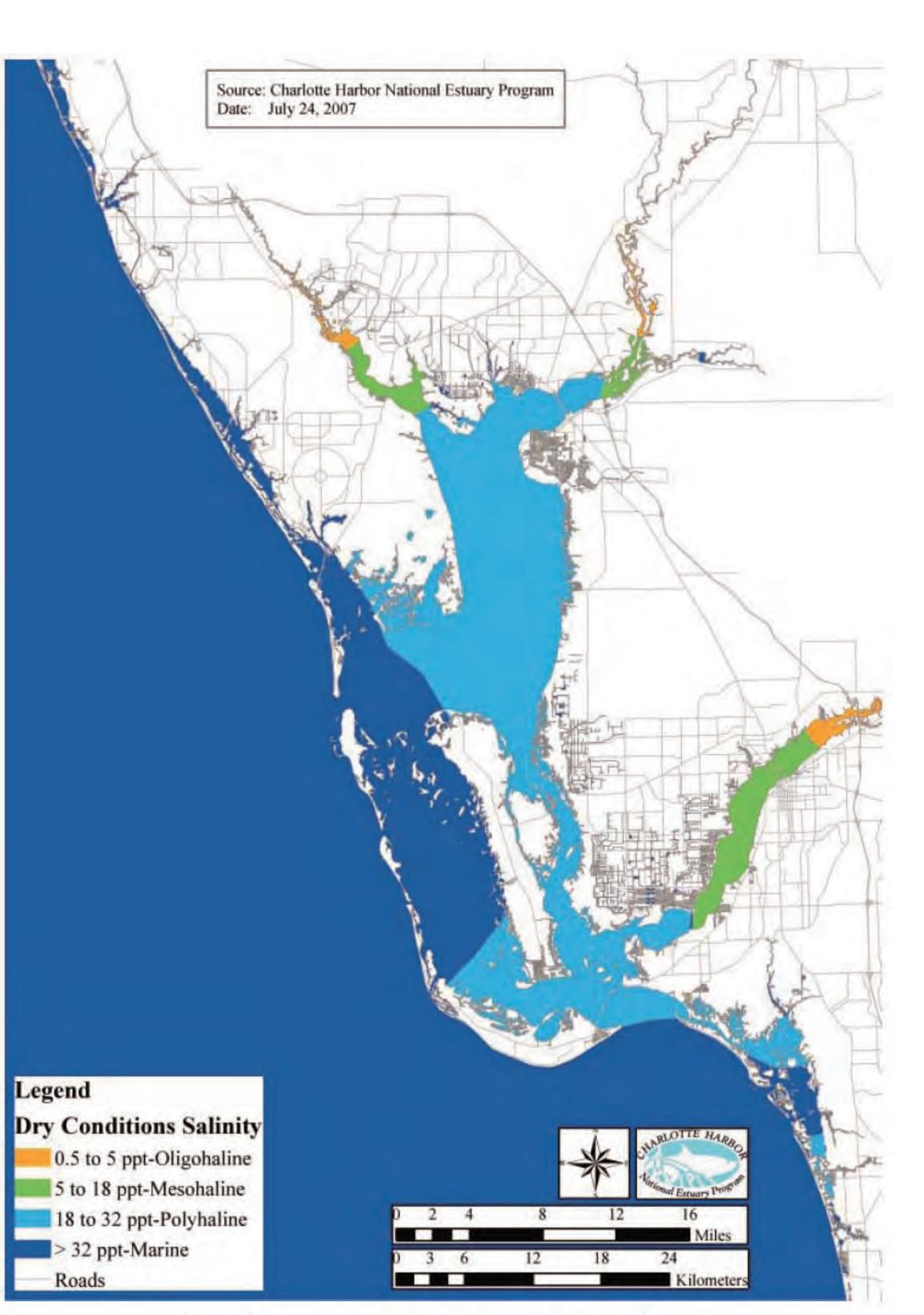
US Army Corps of Engineers BUILDING STRONG ®

Water Resources **Surface Water Resources**

(Source: CHNEP, 2008; Mosaic and CF Industries, 2010)

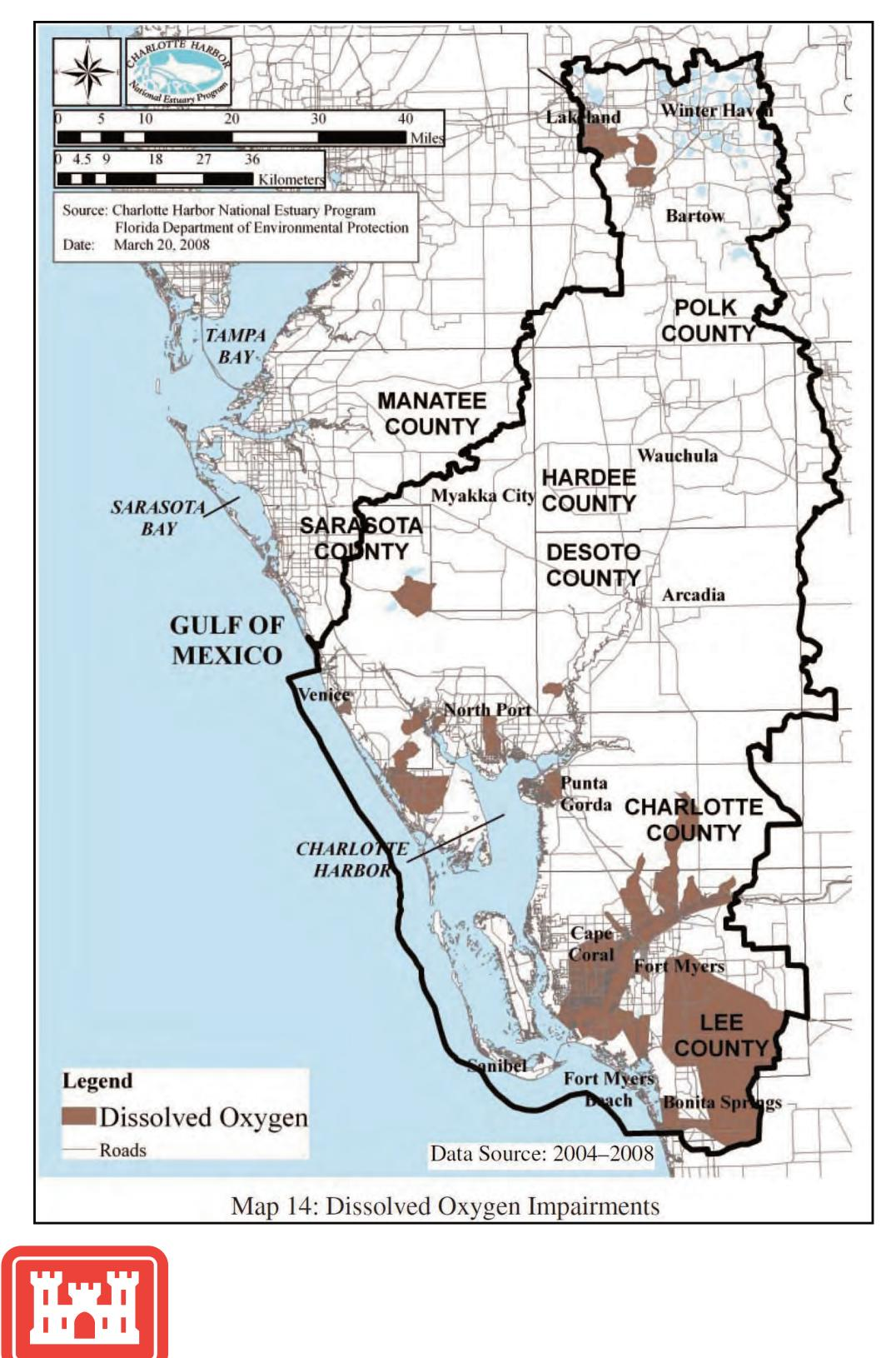
Areawide Environmental Impact Statement for Continued Phosphate Mining in the Central Florida Phosphate District

Roads



Map 9: Hydrologic Vision for Dry Conditions

DISSOLVED OXYGEN



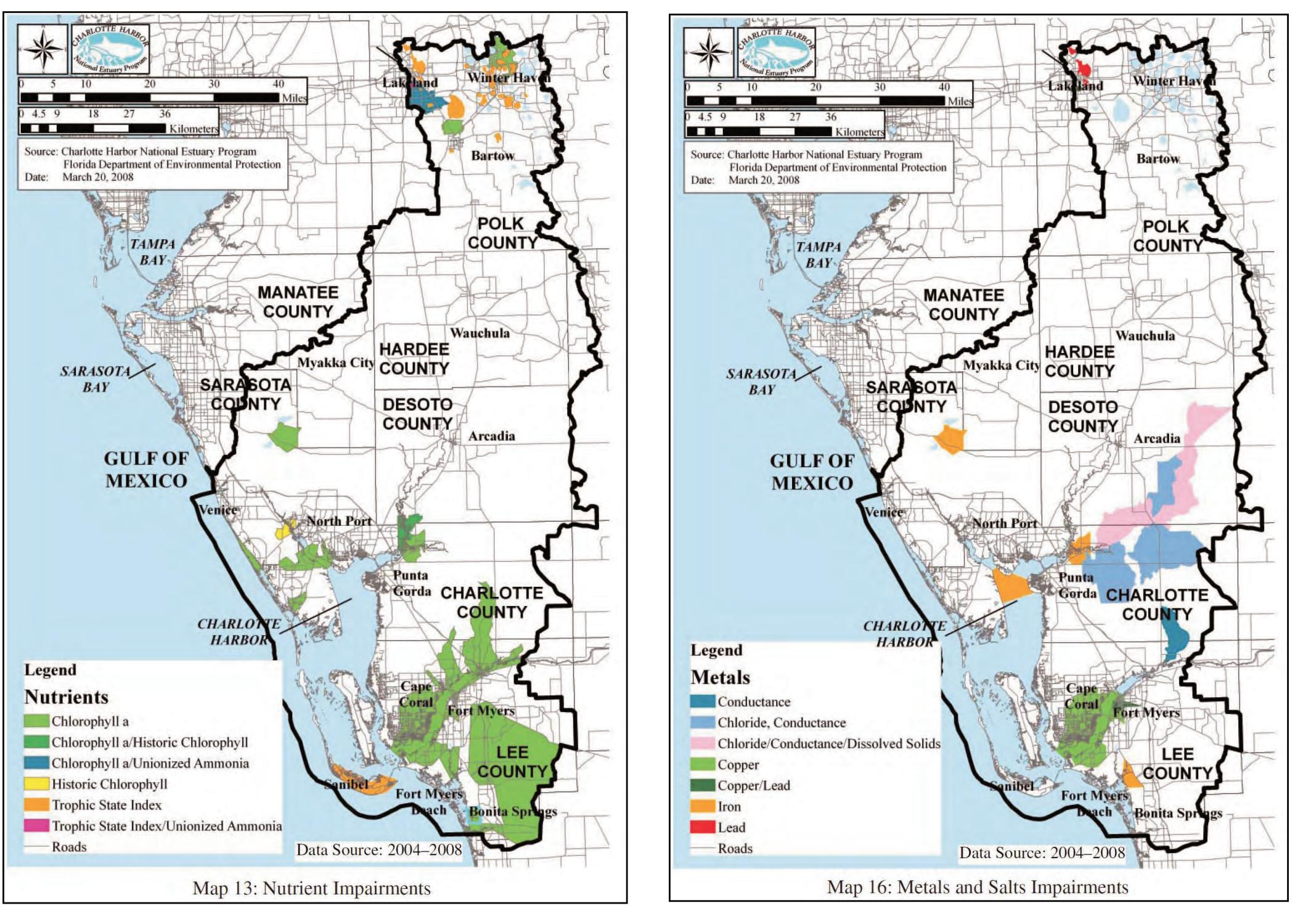
US Army Corps of Engineers BUILDING STRONG ®

ES021711072805TPA

Areawide Environmental Impact Statement for Continued Phosphate Mining in the Central Florida Phosphate District

Water Resources **Regional Surface Water Quality**

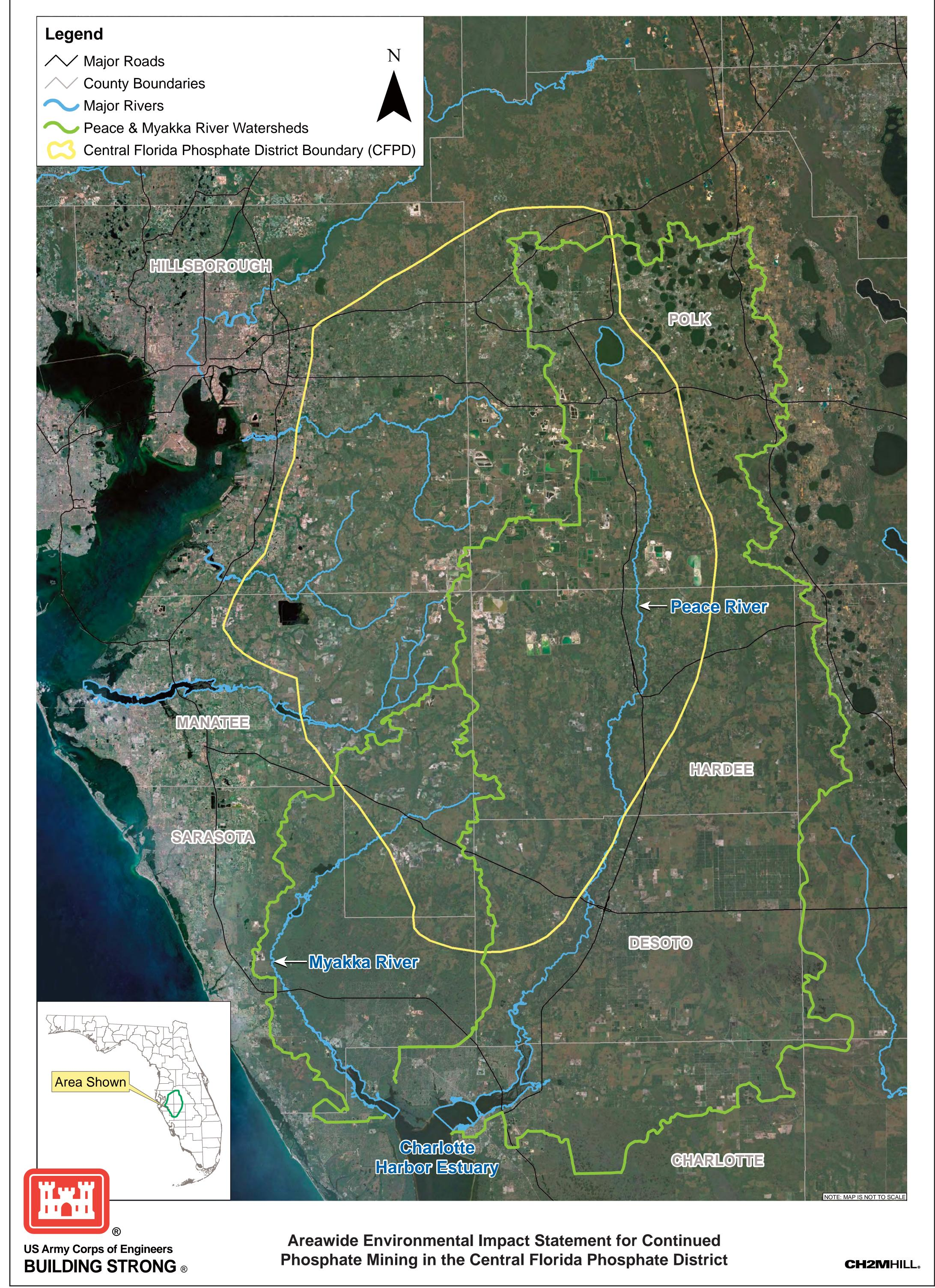
NUTRIENTS



(Source: CHNEP, 2008)

METALS & SALTS

Location of the Central Florida Phosphate District in Relation to the Peace and Myakka River Watersheds



ES021711072805TPA